



Article Transport Inequalities and the Adoption of Intelligent Transportation Systems in Africa: A Research Landscape

Olasupo O. Ajayi ^{1,*}, Antoine B. Bagula ¹, Hloniphani C. Maluleke ¹, and Isaac A. Odun-Ayo ²

- ¹ Department of Computer Science, University of the Western Cape, Bellville, Cape Town 7535, South Africa; abagula@uwc.ac.za (A.B.B.); 3219279@myuwc.ac.za (H.C.M.)
- ² Department of Computer and Information Sciences, Covenant University, Ota 112104, Nigeria; isaac.odun-ayo@covenantuniversity.edu.ng
- * Correspondence: ooajayi@uwc.ac.za

Abstract: Intelligent Transportation Systems (ITS), also known as Smart Transportation, is an infusion of information and communication technologies into transportation. ITS are a key component of smart cities, which have seen rapid global development in the last few decades. This has in turn translated to an increase in the deployment and adoption of ITS, particularly in countries in the Western world. Unfortunately, this is not the case with the developing countries of Africa and Asia, where dilapidated road infrastructure, poorly maintained public/mass transit vehicles and poverty are major concerns. However, the impact of Westernization and "imported technologies" cannot be overlooked; thus, despite the aforementioned challenges, ITS have found their way into African cities. In this paper, a systematic review was performed to determine the state of the art of ITS in Africa. The output of this systematic review was then fed into a hybrid multi-criteria model to analyse the research landscape, identify connections between published works and reveal research gaps and inequalities in African ITS. African peculiarities inhibiting the widespread implementation of ITS were then discussed, followed by the development of a conceptual architecture for an integrated ITS for African cities.

Keywords: African transportation; AHP; DEMATEL; intelligent transportation systems; MCDA; smart transportation

1. Introduction

Transportation can be defined as the movement of people and things from one place to another. This can be through road, water, rail or air (including drones and unmanned aerial vehicles (UAV)). Urbanization translates to an increase in population, which by extension implies a strain on transportation systems. A seemingly obvious solution to this might be to simply build new transportation channels, such as constructing new roads, dredging water routes or laying new train tracks. However, such infrastructural developments are often expensive, take months or years to complete and might not be possible in old and fully built cities; hence, the effective management of existing structures might be the only option. This is where Intelligent Transportation Systems (ITS) come in. ITS provide the unique opportunity to add functionalities to existing transport infrastructure.

There are a number of definitions of ITS, including a system that leverages technologies such as the Internet, mobile communication, big data, cloud computing, computational intelligence and analysis to improve road safety and manage transportation [1]. In [2], it is defined as an integrated system incorporating communication, control, vehicle sensing and electronics technologies to solve and manage traffic-related challenges. The authors in [3] defined it as a system made up of three major components, the primary transportation infrastructure, including buses, cars, road networks, traffic lights; the transportation management system, such as regulatory bodies, traffic rules; and most importantly, the integration of Information and Communication Technology (ICT), such as the Internet, cellular



Citation: Ajayi, O.O.; Bagula, A.B.; Maluleke, H.C.; Odun-Ayo, I.A. Transport Inequalities and the Adoption of Intelligent Transportation Systems in Africa: A Research Landscape. *Sustainability* **2021**, *13*, 12891. https://doi.org/ 10.3390/su132212891

Academic Editor: Lizarraga Carmen

Received: 16 September 2021 Accepted: 13 October 2021 Published: 22 November 2021

Publisher's Note: MDPI stays neutral with regard to jurisdictional claims in published maps and institutional affiliations.



Copyright: © 2021 by the authors. Licensee MDPI, Basel, Switzerland. This article is an open access article distributed under the terms and conditions of the Creative Commons Attribution (CC BY) license (https:// creativecommons.org/licenses/by/ 4.0/). networks (3G/4G/5G), cloud/fog/edge computing and the Global Positioning System (GPS). Common to these definitions is the infusion of ICT into transport systems. Technologies such as the Internet of Things (IoT) allow for the collection of real-time information about traffic movements from various transport media (cars, buses, boats, trains and planes) and their combination with information from roads, traffic controllers and cameras. These processes generate big data, upon which analytics and/or machine learning algorithms can be applied to obtain useful insights to make informed decisions in real time. This infusion enables services such as carpooling, where passengers with the same or close destinations share a single vehicle, and mobility as a service, wherein multiple transport media/services are aggregated and presented as a "journey package". ITS also allow for intelligent traffic management through the use of smart traffic lights [4], smart parking [5], accident detection, vehicle surveillance and tracking, license plate identification, path planning and routing and proactive infrastructure management, among others.

Figure 1 gives our visual illustration of an ITS and includes autonomous vehicles (AV), bicycles (B), traffic/surveillance cameras (C), charging stations (CS), electric bikes (EB), electric vehicles (EV), vehicle services/car-pooling (VS), smart traffic lights (T), drone courier (UC), drone policing (UP), Bus Rapid Transit (PT) and smartphone integration, among others. Table 1 gives a concise description of some of these components.



Figure 1. Visual illustration of Intelligent Transportation System.

However, the concept of ITS is not well formed in Africa as most countries are yet to fully embrace it; hence, there is a high level of inequality. A few countries, such as South Africa, Nigeria, Morocco, Ghana, Ethiopia, Egypt and Algeria, have started making efforts in this direction, but only in their capital/major cities. In this work, we carry out a systematic review of the state-of-the-art with respect to ITS in Africa, employing a bibliographical approach to review research publications on the subject matter within the last five years across African countries. Furthermore, to show the high level of developmental inequalities, we compare the African ITS research landscape with those of Asia and Europe. The contributions of this work are as follows:

- We reveal the status of ITS in Africa, including the number of articles published in the subject area, country-level progress and the specific types of research on ITS being undertaken in Africa.
- We identify cross-cutting connections between published articles.
- We develop a hybrid multi-criteria model that does not rely on expert opinions but instead uses features from the Analytical Hierarchical Process (AHP) as input for a Decision Making Trial and Evaluation (DEMATEL) model. This unique hybrid model is then used to reveal research gaps for future research works in the area of African ITS.
- We discuss the unique challenges of the African transportation landscape.
- We propose a conceptual architecture for an Integrated Intelligent Transportation System suitable for African nations.

Table 1. Descriptive summary of the components of an ITS.

Component	Description
Transport Monitoring and Tracking systems	Monitoring and tracking of vehicles, roads and traffic conditions to provide real-time and on-demand traffic information. Cameras are essential and form a critical part of surveillance systems, license plate recognition and other forms of vehicle/road-related security concerns.
Bus Rapid Transit	A transportation system composed of dedicated road network and buses aimed at providing quality public transit service using limited infrastructure, relatively low capital outlay and minimal cost of operating [6].
Vehicle-as-a-service (VAAS), Car Pooling and Smart Mobility	Provision of real-time, on-demand, multi-modal public transportation options for passengers. VAAS differs from car-pooling in that it incorporates multiple means of transport and offers options such as vehicle leasing and long term rental. Instead of owning vehicles, passengers can simply pay a monthly or weekly fee to have access to vehicles anytime. This eliminates maintenance cost, insurance, registration and other costs associated with vehicle ownership.
Smart Traffic Control	These are adaptive traffic control systems that seek to make informed decisions based on real-time traffic conditions [4]. Their "smartness" is achieved by using a combination of sensors (infrared, ultra-sonic and/or cameras) and machine learning algorithms.
Smart Roads	These are roads that think, feel and can predict the needs of users with the primary aim of improving safety [7]. Sensors are built into these roads, which enable them gather data about various conditions and communicate the data to road users. Some noted characteristics of smart roads include route optimisation (by interacting with road users to avoid or reduce congestion), economic viability (with respect to design, construction, maintenance and operation) and safety consciousness.
Self-driving and Electric cars	Electric vehicles are vehicles with an electric-based propulsion system. They can be pure electric or a hybrid combination of an internal combustion engine (ICE) and batteries. EVs are designed with the ultimate goal of reducing the carbon emissions of ICEs.
Interactive	Multi-directional flow of information between road users, vehicles, traffic management authorities and/or systems. An example might be the use of sensors within smartphones to automatically assess road conditions and passenger comfort level while in transit and transmitting same to regulatory authorities, as described in [1].
Drone/UAV-based Courier	Application of drones (autonomous or controlled) in the transportation of goods such as medical supplies, food and mails.

2. Review of Related Works

Several authors have considered the issue of ITS from varied perspectives and countries. For instance, in [8], the authors presented a taxonomy for designing smart mobility

services. They combined a systematic literature review (to determine the state-of-the-art) with an analysis of the state-of-practice (which gave insight into actual real-world deployments of smart mobility). Their findings revealed 18 research focus areas and 42 real-world operational solutions. The operational solutions were broadly categorised into 12 service areas: driving guidance, transport resources, infrastructure improvement, journey planning, object location, traffic monitoring, transport monitoring, parking, payment, reporting, transport sharing and traffic light optimization. They also considered the various stakeholders within the system, the underlying technologies, potential benefits, open challenges and limitations. The authors in [9] discussed the challenges of implementing ITS in Tehran, Iran. It was reported that, despite the measures put in place, such as the deployment of cameras (for number plate recognition, speed and red light violation), a number of challenges still exist. These include the covering of number plates by drivers, absence of a consolidated driver information database and vandalism of infrastructure. The paper was concluded with suggestions and lessons learnt. In [10], a comprehensive review of the literature within a 10 year span on vehicle-to-vehicle (V2V) communication systems was conducted. Articles were drawn from ScienceDirect, Web-of-Sciences and IEEE Xplore libraries. It was noted that collision avoidance in V2V systems was the state-of-the-art, with research focus being placed on devices, sensors, accurate vehicle detection and situation/scenarios analysis. Finally, the authors developed a hardware system for V2V detection that notifies other vehicles/drivers about aggressive drivers around them. The system retrieved information from the car's on-board diagnostic port, analysed the retrieved information and transmitted this to near-by drivers.

ITS are often seen as a subset of a larger smart city initiatives. In view of this, some articles focused on systematic reviews of smart cities are presented below. The authors in [11] carried out a review of smart city initiatives in developing countries around the world, including countries of Africa, Asia and South America. Their work was based on articles retrieved from the field of Social Sciences in Scopus and Web-of-Sciences repositories. They presented motivating factors for smart cities including population size, technological advancements, economic development, etc., as well as obstacles such as finance, supporting infrastructure, governance and illiteracy. In a similar work, [12] carried out a systematic bibliometric review of articles published between 2009 and 2019 on smart cities, with the aim of developing a visual map of similarities. Though the work was not primarily focused on Africa, it briefly alluded to Africa and Asia as the next hot spots for the rapid emergence of smart cities. The review was conducted using the Web-of-Sciences repository, and six core components of a smart city were identified in the work, namely smart economy, smart governance, smart environment, smart living, smart mobility (ITS) and smart people. From the work, it was reported that over 60% of published articles were from conferences, 24.5% from journals, while editorials, book chapters and magazines made up the rest. The majority of the publications were in the field of Computer Science (34.2%), followed by Engineering (18.5%) and Social Sciences (12.1%), while the others fields made up less than 10% of the publication size. Wahab et al. [3] carried out a review to discover the building blocks of a smart city using 28 articles from Scopus and ScienceDirect repositories. In addition to the six smart city components identified in [12], five other components were identified in this work: smart infrastructure, smart technology, smart water and waste, smart security and smart agriculture.

When considering ITS adaptation in Africa, a number of challenges exist, including intermittent electricity, poor/limited Internet coverage and over-dependence on physical cash (as a means of transaction). Moreover, most of the technological advancements in African transportation are based on templates imported from developed countries [13]. Often, these templates do not work in Africa due to the peculiar nature of the continent. In the article titled "Adapting first world systems to improve African mobility" [14], a number of implementation challenges of directly adapting technologies from the developed world in Africa were discussed. Prominent among the listed challenges are the lack of necessary underlying network infrastructure, limited skills and training, logistics and

poor documentation. Across Africa, informal means of transportation dominate. These include trekking and the use of bicycles, motorcycles and public buses. Most of these transport media are often privately owned or belong to a localised (often poorly regulated) association, as in the case of public buses. Transportation in countries across Africa is often subpar, plagued with irregular fees and non-compliance with road and safety regulations, as well as being unpredictable, overloaded and scarce or non-existent. This is in sharp contrast to what is obtainable in the developed Western world. The authors in [15] thus discussed steps for meeting transportation requirements in Africa, including the creation of formal pedestrian and bicycle pathways, reduction of traffic congestion by using ITS solutions, better enforcement of traffic rules, emphasising passenger safety and the inclusion of the public sector in road construction and policy-making processes.

In an attempt to improve ITS in Africa, the Intelligent Transport Society Africa (ITSA) was set up to promote the advancement of ITS initiatives across Africa. With a formal presence in Ethiopia, Nigeria and South Africa, some of its supported initiatives are the Traffic Signal Control System, ITS highways and Bus Rapid Transport (BRT) solutions in Addis Ababa, Ethiopia; Johannesburg, South Africa and Lagos, Nigeria.

From the reviewed articles, it can be inferred that very few works, if any, have been conducted to explicitly determine the state of research on ITS in Africa. The objective of this paper is thus to address this shortcoming and provide information on the current research landscape on African ITS in contrast to that of Asia and Europe. This paper also seeks to determine the approximate number of published research works, the current research directions and potential avenues for future research work on the subject matter.

3. Methodology

This work is split into two phases. The first is a systematic review, while the second is a multi-criteria analysis. Figure 2 gives a high-level overview of the two phases, with the output of the first phase being fed into the second. We begin with the first phase in this section and then discuss the second in subsequent sections.

Like many other systematic reviews, we searched through a number of digital repositories using specific keywords. Our methodology for this phase is labelled "A" in Figure 2 and consists of three main processes, which are data collection, filtration and output. These processes are described as follows:

- Data Collection: This step involves collecting publications on or related to ITS in Africa. We used three repositories as our data sources: Elsevier, Springer and IEEE Xplore. These were chosen because they are arguably the three most common publishers of journals, conference proceedings and book chapters. Two keywords—"intelligent transportation" and "smart transportation"—were used as our search phrases. We selected four fields of study—"Computer Science", "Engineering", "Social Science" and "Environmental Science"—as most of the publications on ITS in Elsevier were in these fields. To ensure recency, we only selected publications within the last five years (2016–2020). For both search phrases, we found 11,789 and 12,847 results, respectively, in Elsevier.
- Filtration: In filtering results from the Elsevier repository, we narrowed down our search by including "Africa" in the search phrases; that is, "Africa Intelligent Transportation" and "Africa Smart Transportation". These resulted in 1277 and 605 results, respectively. We then merged both phrases into "Africa" AND "Intelligent" OR "Smart" "Transportation". After removing duplicates, we were left with 315 unique publications comprising reviews, research articles and book chapters. Finally, we read through each title, abstract and key/index words to filter out irrelevant or non-directly related articles, particularly those that only briefly mentioned ITS or discussed it as a subset of a larger smart city ecosystem. This narrowed our result to 56 articles, 14 of which were explicitly focused on ITS in an African context [16–29].

We also considered Springer and IEEE Xplore, both of which often publish proceedings of conferences hosted in Africa, such as the EAI Africomm, IST-Africa and Information

Communications Technology and Society (ICTAS). Similar data collection and filtration processes to those performed with Elsevier were repeated for both repositories. For Springer, 19 articles were returned, while IEEE Xplore yielded 20 articles primarily focused on ITS in Africa.

For comparison purposes and to show the sharp contrast and inequality in ITS research in Africa compared to the rest of the world, we repeated the same search (and filtration) process for Europe and Asia. It was observed that while there were only 14 articles relating to ITS in Africa published in Elsevier, there were about 248 relating to European ITS and 89 for ITS in Asia. A similar trend was also observed with the IEEE Xplore repository, with about 83 published articles on ITS in Europe and 51 on ITS in Asia. These numbers are more than double the number of published articles in IEEE Xplore on ITS in Africa (20). Finally, for Springer, there were 172 and 68 articles published on European ITS and Asia ITS, respectively—a huge difference from the mere 19 on African ITS.

- Phase 1 Output: In total, between 2016 and 2020, there were 503 articles on ITS in Europe, 208 on Asian ITS and only 53 articles on ITS in Africa published in the 3 libraries considered. Since the focus of this study is on African ITS, we would cite articles relating to Africa, while for Asia and Europe, we would only state the cumulative of articles rather than citing the individual articles. A concise summary of the research foci and corresponding article counts is given on Table 2. These were then fed into phase 2 (labelled B in Figure 2), where multi-criteria analysis was carried out.
- **Phase 2:** The processes carried out in phase 2 are briefly enumerated here but detailed in Section 5.
 - Construction of pair-wise matrix from phase 1's output;
 - Calculation of scaled criteria weights;
 - DEMATEL analysis;
 - Output the research landscape and gaps in African-ITS.

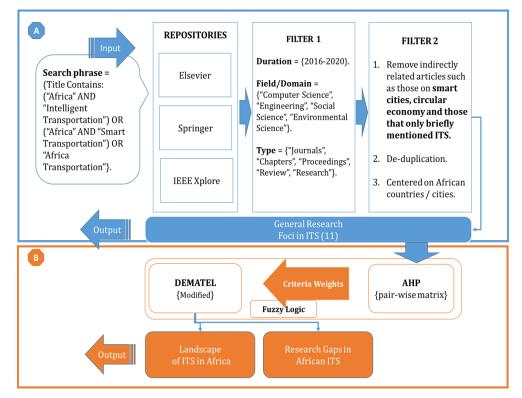


Figure 2. Survey methodology.

				AFRIC	CA				ASIA			EUROPE	
	Research Focus	Elsevier	Ref.	Springer	Ref.	IEEE	Ref.	Elsevier	Springer	IEEE	Elsevier	Springer	IEEE
1	Monitoring and Control (MC)	3	[16–18]	1	[4]	2	[30,31]	4	2	8	15	4	4
2	Economic Impact (EI)			1	[32]	4	[33–36]	12	6	2	19	17	5
3	Planning & Infrastructure (PI)	1	[19]	2	[37,38]	1	[39]	3	5	5	23	24	16
4	Surveys (SV)	3	[20-22]	4	[38,40-42]	1	[43]	13	11	2	34	26	15
5	Big Data, ML, Analytics & Cloud (BMAC)			1	[44]	3	[45-47]	10	9	4	22	18	9
6	Role of ICT & Smart Phones (ISP)	1	[23]	3	[48–50]	3	[51–53]	9	7	10	32	31	7
7	Supply Chain /Logistics (SL)	1	[24]	1	[54]	1	[55]	7	10	0	22	11	1
8	Ride Hailing, Smart/Dynamic Mobility (RM)	1	[25]	1	[56]	1	[57]	5	6	2	8	4	0
9	Health & Safety (HS)	2	[26,27]	2	[58,59]	2	[60,61]	9	8	3	33	14	8
10	Energy (EN)	1	[28]	2	[62,63]	1	[64]	8	3	4	17	4	17
11	UAVs, Security, etc. (Others)	1	[29]	1	[65]	1	[66]	9	1	11	23	19	1

Table 2. State of research on ITS in Africa vs. Asia and Europe.

4. Research Findings-Systematic Review

In this section, we perform a classic systematic review and discuss the 53 articles considered and the respective research domains under which they fall.

4.1. Taxonomy of ITS Research in Africa

We perform a taxonomy of ITS in Africa with the intention of broadly categorising published articles into respective research domains. Upon analysing and categorising the articles obtained from the data collection and filtration phases shown in Figure 2, 11 primary research directions were identified, which are depicted in Figure 3.

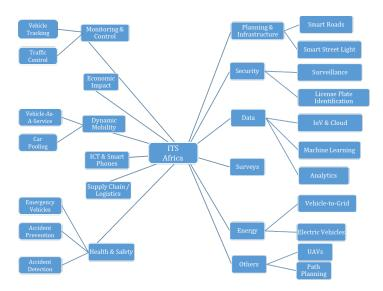


Figure 3. Taxonomy of ITS research in Africa.

Of the 11 research domains identified, literature surveys had the highest number of published articles (eight), followed by "Roles of ICT and smart phones" (seven articles), while "Energy" and "Supply Chain/Logistics" had the lowest numbers of published articles, at three each. As stated in the previous section, we repeated the same processes for ITS in Asia and Europe. Figures 4–6 give a graphical comparison of the number of articles published for each research domain in Elsevier, Springer and IEEE Xplore for the three continents (Africa, Asia and Europe).

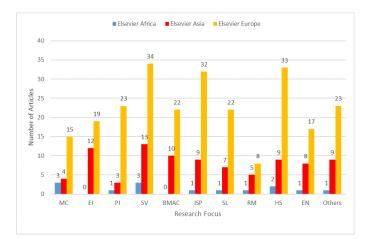


Figure 4. ITS publications in Elsevier.

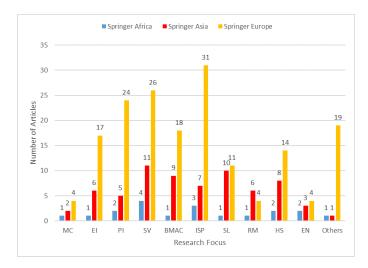


Figure 5. ITS publications in Springer.

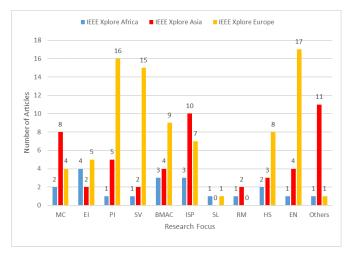


Figure 6. ITS publications in IEEE Xplore.

1. Monitoring and Control: These are research works that focus on monitoring and controlling road traffic in real-time. The authors in [17] proposed an ITS communication architecture for traffic surveillance in developing countries by concentrating on areas prone to accidents. They began by using a dual control point system (Treatment and Relay Control Points) to collect traffic information. Using these control points, they proposed a low-cost solution for traffic surveillance. The optimal placement of these control points was modelled as a multi-objective problem and was solved using a variant of the Genetic algorithm. In [16], the authors reviewed the state of traffic control systems in Johannesburg, South Africa. The authors reported on the effect of traffic congestion in the city and the impact ITS can have at "un-signalised junctions". This was done by collecting relevant data and employing artificial intelligence in vehicle-to-vehicle communication and decision making. In [18], the poor luminosity of traffic control lights was considered as a potential cause of driver violations. To tackle this, the authors designed a hybrid lighting system made up of halogen and Light Emitting Diode (LED) lights. The proposed solution was bright enough to attract drivers' attention and overcome surrounding ambient lights yet remain energy efficient. In [4], the authors proposed a smart traffic light system based on computer vision. Their proposal was to fit traffic lights with light-weight cameras to dynamically capture the road situation as images. The images were then run through a Single Short Detector (SSD) image processing algorithm to obtain traffic density, which was then used to adjust the timing sequence of the traffic lights. To measure the efficiency of their system, they considered traffic intersections as an M/M/1

machine and compared their solution with the classic Round-Robin algorithm used in "dumb" traffic lights. In a similar work, the authors in [30] worked on traffic light preemption for medical emergency vehicles (MEV). They considered multiple traffic lights along an MEV's path to/from a hospital and modelled these as a Jackson queue of machines. Their proposed model was able to detect an MEV and switch the traffic

of machines. Their proposed model was able to detect an MEV and switch the traffic light to green in order to eliminate/reduce delays along the MEV's path. In [31], a marine radar-based solution for monitoring maritime traffic congestion along the Congo River Basin was proposed. When bench-marked against the classic solution, it was shown that the proposed solution was able to use radar images to survey and provide real-time information about traffic, which was used to improve traffic coordination, safety and management.

- 2. Economic Impact: Mboup in [32] discussed various opportunities of ICT in urban smart cities and used Dakar in Senegal as a case study. The author focused on a number of issues in the city including flooding and traffic congestion, which have adverse effects on the economy. In addressing the traffic issue, the author reported that solutions such as the PDU 2025 urban mobility plan had been put in place; however, plans for road constructions were omitted. Identified benefits of ICT in Dakar's transportation included real-time passenger information, which could help guide the scheduling and incorporation of big data analytics, which can help efficiently manage transportation assets, improve safety, reduce traffic congestion and by extension boost the city's economy. In many parts of sub-Saharan Africa, land-based haulage is primarily conducted through the use of trucks. In [33], the authors presented an empirical model for conserving fuel by considering factors such as route, traffic conditions, driving habit, truck engine size, etc. The authors then determined the impact of each factor on fuel consumption and used a linear regression model to predict consumption levels for new routes. In a similar work, the authors in [34] studied the impact of road inclination and payload on fuel consumption in truck haulage; while in [35], the authors considered a model to enforce compliance with highway speed limits through fuel-saving incentives. It was observed that by driving in a fuel-saving manner, minibus drivers in South Africa could potentially increase their weekly revenue by almost 200%. In [36], a model for determining the economic viability of maritime tyre shipping across ports in South Africa was developed.
- 3. **Planning and Infrastructure:** In [19], the impact of autonomous vehicles on public roads was considered through the use of accelerated pavement testing data. Guide-lines for utilising the data to ensure that pavement structures are able to support additional usage by autonomous vehicles were given. In [37], the authors considered the classic Vehicle Ad Hoc Network (VANET) and noted one of its major shortcomings, which is the slow detection of events on the road, possibly because of high mobility or the low number of road side units. To tackle this, they proposed a hybrid combination of VANET and Wireless Sensor Networks (WSN). This combination enabled the easy monitoring of road condition and infrastructure. The work was concluded with discussions on application areas, communication protocols and potential future directions. The authors in [39] developed a model that utilised a smartphone to collect and disseminate information about the status of road infrastructure in Kenya in a manner that conserves data.
- 4. **Surveys:** The majority of the articles on ITS in Africa are surveys, though they investigate diverse subject areas. For instance, in [20], the focus was on adapting transportation models from advanced countries into developing countries. They discussed the challenges of implementing ITS in Africa, surveyed road transport network models and proposed solutions for monitoring traffic on inter-urban roads in Africa. In [22], the authors carried out an analysis of the perceived quality of service of bus mobility using Ghanaian students as a case study. In [40], the focus was on infrastructure to support ITS in Dakar, Senegal, and the authors discussed classical versus contemporary means of transportation as well as the role of BRT as a transition

medium. Finally, ICT was identified as a key enabler for ITS, and key steps taken by the Senegalese government to support ICT development in Senegal were discussed. In [41], the authors focused on the status of ITS in Ethiopia and gave suggestions for progression. In [43], the authors discussed the influence of ITS on road freight in Zimbabwe, while the role of the IoT in vehicular technology in Egypt was the focus of discussion in [42].

- 5. Big Data, ML, Analytics and Cloud: In [44], fog computing was used to evaluate the performance of a surveillance application that accepts feeds from multiple cameras and tracks multiple vehicles simultaneously. The higher the number of vehicles being monitored, the more computation resources were used, and this was primarily because of network bandwidth utilisation. In [45], the authors applied two variants of the Cuckoo search optimisation algorithm to tackle the short single-loop limitation of VANET. The proposed models performed well when bench-marked against two variants of the Genetic algorithm, particularly in cases of medium to high vehicular density. A driver advisory system was proposed in [46], which used machine learning algorithms to provide information about points of interest along roads that are unfamiliar to drivers. These points of interest might include speed-limited zones, speed breaks and poorly lit areas. The advisory system was deployed on an Android smartphone and incorporated text-to-speech support. A similar auditory solution was proposed in [47] but as an intelligent speed notification system, which repeatedly warned drivers against speeding. In [67], minibuses were proposed as alternatives to GSM for "transporting" data from smart meters to control centers.
- 6. Role of ICT and Smart Phones: Two pedestals upon which ITS stands are ICT and smart phones. The following works discussed their roles in African ITS. In [23], the authors surveyed the complementary relationship between telecommunication and transport (road and rail) in Ghana. Bashingi et al. [48] discussed various challenges of integrating ICT into the public transportation systems in a major city in South Africa. Some of the identified issues were finance, vandalism, driver distraction and cellular network coverage. The authors then suggested training, law enforcement and improving ICT infrastructure as potential solutions. Bashingi et al. [49] discussed the utilisation of ICT in transportation in cities in Botswana and South Africa. The level of knowledge among passengers about the potentials of ICT in transportation and their willingness to use it were some of the focus areas. The work also discussed the status of ICT in these cities and its capacity to support transportation. The authors in [51] investigated the application of smartphones in determining driving behaviours influenced by road conditions in Kenya. It was inferred that the presence of potholes, unlabelled speed bumps and similar obstacles influenced driving patterns and consequently impacted on insurance (in the context of Usage-Based Insurance). Their proposed model utilised sensors in the smartphone to collect relevant data and then analysed the data to obtain a real-world representation of actual driving scenarios. In [52], Android-based smartphones were used to pre-empt traffic lights for emergency vehicles such as ambulances, while Wang and his team presented a model that utilised smartphones to map out strategies for designing national and regional roads in Senegal [53]. Their model gathered data about passenger movement from their smartphones, analysed the data and produced an optimised road network.
- 7. **Supply Chain and Logistics:** The authors in [54] presented a framework which integrates multiple low-cost IoT platforms for information gathering and the management of fleets of public transportation vehicles in a South African city. With regards to the indoor transportation of goods, such as within factories, laboratories and malls, [24] developed a sensor-based hybrid multi-purpose cart-trolley. The carts are fitted with proximity sensors and are capable of being controlled remotely via a smart phone application. In addressing issues relating to cargo losses and lack of real-time information about perishable goods, [55] presented a model that combined Radio Frequency Identification (RFID) sensors with a neural network. Passing the data collected from

the RFID sensors to the neural network model, the authors were able to monitor the current temperature of perishable goods in real-time as well as better estimate future temperature variations.

- 8. Ride Hailing and Smart Mobility: There is a growing call for vehicle on-demand and vehicle-as-a-service approaches among the younger generation. These services give passengers access to means of transportation from anywhere and at any time without the hassles and recurrent expenses associated with owning and maintaining vehicles. From an African perspective, Yasin et al., in proposing a solution to the growing population and mobility challenges in Tunisia, studied the acceptability of an alternate e-minibus transport system [25]. They considered social factors, such as the road worthiness certificate of the vehicles, identity and gender of the driver, driving speed, affordability, availability and reliability, as critical to the acceptance of this means of transportation. In the work done in [57], the authors sought to aggregate data about the travel patterns and demands of passengers in Senegal. To achieve this, they used location data extracted from smartphones to obtain an origin-destination matrix, from which travel demand patterns could be inferred. In [56], travel patterns and characteristics of Uber passengers in South Africa were studied. The study was based on online surveys and gave insights into the locations and average travel distances of commuters.
- 9. Health and Safety: From the health and safety perspective of ITS commuters, [26] carried out a survey of published articles. The authors presented a landscape of healthcare from the perspectives of medical emergency vehicles, autonomous vehicles and the potential roles (and advantages) of robots as vehicle drivers. In [27], the authors developed a model to evaluate risky driving behaviours by combining data extracted from an accelerometer and speedometer. Their model enabled them to detect both acceptable and non-acceptable driving behaviour as well as to detect the shortcomings of other thresholds suggested in literature. In assessing the actual cost implications of road accidents and collisions, Makaba et al. proposed a framework based on the Bayesian network that took into consideration expert opinions as well as actual road accident data [58]. In [59], the authors surveyed the role of the IoT in road safety including determining the ideal braking distance and driver negligence detection, as well as weather and other factors that could help avoid road accidents. In [60], a tripartite framework for accident prevention in Morocco was presented. The three factors considered by the framework were human, environmental and vehicular factors, though emphasis was placed more on the vehicular factor.
- 10. Energy: In the work of Maduekwe et al. [28], the authors sought to examine the current transportation situation in Lagos, Nigeria and proposed a transformative solution for energy and greenhouse gas emission. To achieve this, they employed the Long Range Energy Alternative Planning (LEAP) and concluded that the 50% emission target of 2032 can only be reached by reducing the limits on vehicle age to 22 years and maintaining a vehicle growth rate of 2%. With regards to fossil fuel and the roles of electric vehicles in ITS in Africa, [63] presented the state of affairs on Africa's readiness for the shift from carbon-based fuel to renewable alternatives. Noting that availability and wide access to energy are still limiting factors crippling many African economies, the authors presented some of the efforts being taken, mitigating issues and potential paths for progress. In [62], the authors investigated the penetration of electric vehicles in South Africa, including the impact these vehicles have on the already stretched electricity grid as well as the transport sector in general; conversely, [64] discussed a number of advantages of electric vehicles, including powering homes (vehicle-to-grid).
- 11. **Others:** In [29], the path planning and navigation of autonomous drones was presented. In their work, they considered a use case of fire detection and relied on numerous sensors including accelerometer, gyroscope and air composition sensors to achieve real-time navigation while taking altitude and distance into consideration.

In [65], a dynamic broadcast storm mitigation algorithm was proposed as an alternative to cooperative awareness messages to enhance inter-vehicular communication in Vehicle Ad Hoc Networks, especially during traffic congestion. From a security perspective, [66] proposed a model for license plate recognition using images from open/crowd-sourced cameras. In order to enhance the images from these cameras, the authors proposed a model that considered factors relating to the environment such as ambient lightning conditions and those relating to the cameras (lens, aperture size, image sensor and angles and motion blur effects). By using an opto-electronic model, the authors were able to select the cameras that gave the best images suitable for license recognition.

4.2. Cross-Cutting Connection

Beyond simply reviewing existing works, we sought to find cross-cutting similarities/connections between the various articles that have been published on the subject matter from the perspective of the identified research domains and to highlight inequalities in ITS deployment across African nations. These are summarised in Figure 7 and on Table A1 in the Appendix A.

From Table A1, a number of cross-cutting similarities can be identified; for instance, most works that focused on traffic control were only verified using software simulations [16–30]. This was also the case with works on fuel conservation, wherein economic and empirical models dominated [33–35]. The Vehicular Ad-hoc Network (VANET) was the most used simulation platform for research on vehicle-to-vehicle (V2V), vehicle-to-infrastructure (V2I) and Internet-of-vehicles (IoV) approaches. In some works, it was used purely as a test bed, while others proposed modifications to it using Cuckoo Search Optimisation (CSO) in [45] and the Dynamic Broadcast Storm Mitigation Algorithm (DBSMA) in [65].

In most cases where driver engagement was required, such as in works that sought to reduce speeding [47], monitor driving behaviours [27,51] or detect drowsiness [61], smart phones (specifically Android) were used. Due to their ubiquity, smart phones have also been used as cost-effective ways of collecting data about road conditions for infrastructure planning [39,53,57]. Besides smart phones, a combination of IoT and WSN has also been used to gather data for infrastructure planning and accident prevention, as conducted in [37,54,59,60]. Regarding security, most authors relied on the use of cameras. These cameras might either be connected to a Raspberry Pi to capture license plate numbers [66] or connected to a fog computing infrastructure for traffic management and vehicle tracking [44].

Though most of the published articles focused on road networks, a few proposed solutions for indoor spaces (warehouses) [24], waterways [31], railway [23] and aerial [29] transport. Similarly, most of the reviewed articles were on vehicles with ICEs, with the exception of [62,64], which discussed electric vehicles. Finally, on the table, the inequality in ITS research across African nations is visible. It can clearly be seen that South Africa leads research on ITS in Africa, with 28 publications. This is followed by Nigeria (5), Senegal (4), Kenya (3), Ghana (2) and Zimbabwe (2); other countries include Algeria (1), Botswana (1), Cameroon (1), DRC (1), Egypt (1), Ethiopia (1), Morocco (1), Tunisia (1), Zambia (1) and Zimbabwe (1). This amounts to 15 out of the 55 countries in Africa, or a mere 27%. Figure 7 gives a graphical illustration of this distribution.

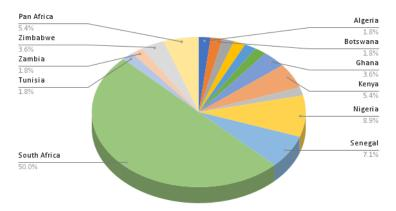


Figure 7. Country distribution of ITS research publications in Africa between 2016–2020.

5. Research Findings—Multi-Criteria Analysis

In this section, we discuss the second phase of our research methodology, labelled "B" in Figure 2. Here, we go beyond the systematic survey and present an analysis of the research works on ITS in Africa using Multi-Criteria Decision Analysis (MCDA).

5.1. Multi-Criteria Analysis of African ITS

MCDA is often used for prioritisation, comparison of alternatives and ranking. Our decision to use MCDA is based on the premise that we seek to analyse the African ITS research space and compare the various research sub-domains. This could potentially guide emerging researchers in determining the most appropriate domain to consider.

The Analytical Hierarchical Process (AHP) [68] and Decision Making Trial and Evaluation (DEMATEL) [69] approach are both MCDA models and have been extensively used by researchers in various domains. Their processes are well documented in the literature and thus only briefly described in this work. Some notable application areas of these models include human resources [70], logistics and transportation [71,72]. Traditionally, expert opinions would be used to determine the relationship between two factors when performing MCDA. These opinions would be expressed as a relationship matrix and fed as an input into a chosen multi-criteria model. This is similar to the work done in [70,72–74]. However, unlike those works, rather than relying on expert opinions, we considered the actual output of the survey of existing works as the input to our model. This removes any form of bias, uncertainty or vagueness, and is more scientific, as it is backed by facts (publication counts) rather than human opinions.

To achieve this, we first constructed a pair-wise matrix—a concept borrowed from AHP. The value of each row of the pair-wise matrix was based on publication count per research sub-domain (output of our systematic survey). This pair-wise matrix was then normalised to obtain the criteria weights of each sub-domain. These criteria weights were floating-point values; hence, we applied fuzzy logic to determine the linguistic variable to which they belong. Though our reason for using fuzzy logic differs from those used in related works [72,73], we still arrived at the same point of needing fuzzification. Finally, we fed the values into a DEMATEL model for the analysis of the African ITS research landscape.

DEMATEL, like most other MCDA models, requires the expert opinions to be converted into a relationship matrix. To achieve this, we used the linguistic transformation table shown in Table 3. This table consists of four linguistic variables relating to the expert opinion on certain research domains with regards to African ITS. These would normally have been obtained from domain experts by using questionnaires; however, in our case, we used the output of the systematic review instead. From least to most common, these linguistic variables are Non-Existent (NE)—which implies that the domain is largely overlooked, Low or Rare (LR), Fairly Common (FC) and Very Common (VC)—implying a well research domain.

Linguistic Variables	Numeric	TFN (l,m,u)
NE (Non-Existent)	0	0,0,1
LR (Low/Rare)	2	1,2,3
FC (Fairly Common)	4	3,4,5
VC (Very Common)	6	5,6,6

 Table 3. Linguistic transformation table.

The output of DEMATEL analysis is a scatter plot that shows the most influential research sub-domains and the least researched areas. The entire analysis process is summarised in Algorithm 1.

Algorithm 1 shows the two key differences between our work and existing works, which are as follows:

- The use of weighted publication counts rather than expert opinions as inputs to the DEMATEL model (steps 1–6);
- The slight modification of the DEMATEL model to use row–column relationships and inverse-relationships at the first phase rather than expert opinions (steps 7 and 8), and this was borrowed from AHP. In justifying this, if we assume that an article can only be published in a single place (book, journal or proceedings), then there exists a binary dependency relationship between these articles. AHP works best with dependent entities, and since our assumption often holds true in reality, then our model can be assumed to be applicable in this respect.

5.2. Results of Multi-Criteria Analysis

5.2.1. Criteria Weights Using AHP

A prominent requirement of AHP is the hierarchical diagram. For this work, the primary objective is to analyze research articles on ITS in Africa published by Elsevier, Springer and IEEE. The corresponding hierarchical diagram is shown in Figure 8, with the primary goal at the topmost level, the various research domains at the middle level and available publishing alternatives at the lowest level. The 11 sub-domains in the middle layer are mapped to values R1 to R11.

As stated in the previous Section 5, the article count per research sub-domain obtained from our systematic analysis was used as an input to the AHP model. The obtained normalised pair-wise table is shown in Table 4.

It can be observed from the criteria weights column on Table 4 that R4 (Surveys) was the most prominent research domain, followed by R6 (Roles of ICT and Smart Phones). R7 (Supply Chain), R8 (Ride Hailing) and R11 (UAVs) were the least researched areas. A plot of the criteria weights shows a graph similar to Figure 4 (this is not repeated for space saving purposes).

16 of 29

Algorithm 1 Modified DEMATEL Analysis Algorithm.

- 1. Perform survey of published literature in African-ITS
- 2. Get the total count of prominent research sub-domains in African-ITS N
- 3. Get number of publications per research sub-domain R_i .

$$N = \sum_{i=0}^{n} R_i, i = 0, 1 \dots n$$

- 4. Construct a Pair-wise matrix P_i using R_i as input.
- 5. Normalize *P* and obtain criteria weights W_i of each research sub-domain R_i .

6. Fuzzification step:

- Since W_i are floating-point values, find degree of membership using Equation (1).
- Map the obtained fuzzy value to the corresponding numerical value on the linguistic transformation table (Table 3) to get crisp values W_i^{\prime} .

7. Feed the output (W') into the DEMATEL model.

- 8. Construct a direct impact matrix (X) by:
- Set $Row_0 = Column_0 = W'$ •
- For Row i = 1 to n: $Row_i = W'_i / Col_i$.
- For Col j = 1 to n: $Col_j = 1/Row_i$
- Set $Diagonal_{rc} = 0, \forall r = c$ •

9. Normalize X to obtain a direct influence matrix (Y), using:

$$Scalar = \frac{1}{\max \sum_{j=1}^{n} Col_{ij}}, 1 \le i \le n$$

$$Y = Scalar * X$$

10. Construct a total relation matrix using:

$$T = Y(I - Y)^{-1}$$

11. Obtain the degrees of influence and impact using:

- Degree of Influence (D) = $\sum_{j=1}^{n} Row_{ij}(i, j = 1, 2...n)$ Degree of Impact (M) = $\sum_{j=1}^{n} Col_{ij}(i, j = 1, 2...n)$
- These are respectively the degree to "dominance" (prominence) and "recessiveness" of research sub-domains.

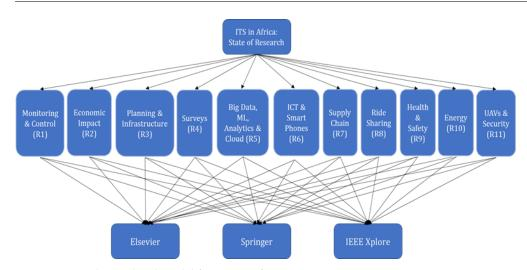


Figure 8. AHP hierarchical model for ITS in Africa.

		R1	R2	R3	R4	R5	R6	R7	R8	R9	R10	R11	Criteria
		6	5	4	8	4	7	3	3	6	4	3	Weights
R1	6	0.113	0.113	0.113	0.113	0.113	0.113	0.113	0.113	0.113	0.113	0.113	0.11
R2	5	0.094	0.094	0.094	0.094	0.094	0.094	0.094	0.094	0.094	0.094	0.094	0.09
R3	4	0.075	0.075	0.075	0.075	0.075	0.075	0.075	0.075	0.075	0.075	0.075	0.08
R4	8	0.151	0.151	0.151	0.151	0.151	0.151	0.151	0.151	0.151	0.151	0.151	0.15
R5	4	0.075	0.075	0.075	0.075	0.075	0.075	0.075	0.075	0.075	0.075	0.075	0.08
R6	7	0.132	0.132	0.132	0.132	0.132	0.132	0.132	0.132	0.132	0.132	0.132	0.13
R7	3	0.057	0.057	0.057	0.057	0.057	0.057	0.057	0.057	0.057	0.057	0.057	0.06
R8	3	0.057	0.057	0.057	0.057	0.057	0.057	0.057	0.057	0.057	0.057	0.057	0.06
R9	6	0.113	0.113	0.113	0.113	0.113	0.113	0.113	0.113	0.113	0.113	0.113	0.11
R10	4	0.075	0.075	0.075	0.075	0.075	0.075	0.075	0.075	0.075	0.075	0.075	0.08
R11	3	0.057	0.057	0.057	0.057	0.057	0.057	0.057	0.057	0.057	0.057	0.057	0.06

Table 4. Normalised pair-wise matrix.

5.2.2. Fuzzification Process

The criteria weights in Table 4 were scaled to values between 0 and 6 using $SCW_i = (CW_i - Min)/(Max - Min)$, where Min and Max are 0 and 6, respectively, which correspond with the numerical values in the linguistic transformation table (Table 3). Fuzzy logic was then used to determine the corresponding linguistic variable to which each scaled criteria weight belonged. For this work, we used the triangular fuzzification method; this is a fuzzification process that is well researched in the literature and thus only briefly summarised in Equation (1) and depicted in Figure 9.

$$\mu(x) = (max\{i-1,0\}, i, min\{i-1,n\}), i \in 0, 1, \dots, n \begin{cases} 0, x \le 1\\ subject : \frac{(x-l)}{(m-l)}, l \le x \le m\\ \frac{(u-x)}{(u-m)}, m \le x \le u\\ 0, x \ge u \end{cases}$$
(1)

where l, m and u are lower, middle and upper values on the fuzzy membership function, respectively.

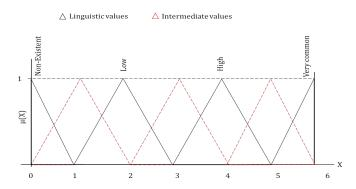


Figure 9. Fuzzification of linguistic variables.

The result of this mapping process is shown in Table 5. For referencing purposes, the corresponding linguistic variables were also included. Most of the sub-domains were categorised as Low or Rare (LR), and this is correct, as our systematic survey shows that there are generally limited numbers of publications on ITS in Africa.

Research Sub-Domain	Scaled Criteria Weight (SCW)	Numeric Mapping	Linguistic Variable
	2.264	2	LR
R2	1.887	2	LR
R3	1.509	2	LR
R4	3.019	3	FC
R5	1.509	2	LR
R6	2.642	3	FC
R7	1.132	1	LR
R8	1.132	1	LR
R9	2.264	2	LR
R10	R10 1.509		LR
R11	1.132	1	LR

Table 5. Criteria Weight Mapping.

5.2.3. DEMATEL Analysis

Upon completing the mapping phase using fuzzy logic, the SCW were then passed as inputs to the DEMATEL model. The corresponding normalised direct influence and total relation matrices are shown on Tables 6 and 7. These were obtained by following steps 9 and 10 of Algorithm 1.

 Table 6. Direct influence matrix.

		R1	R2	R3	R4	R5	R6	R 7	R8	R9	R10	R11
		2	2	2	3	2	3	1	1	2	2	1
R1	2	0.00	0.05	0.05	0.08	0.05	0.08	0.03	0.03	0.05	0.05	0.03
R2	2	0.05	0.00	0.05	0.08	0.05	0.08	0.03	0.03	0.05	0.05	0.03
R3	2	0.05	0.05	0.00	0.08	0.05	0.08	0.03	0.03	0.05	0.05	0.03
R4	3	0.04	0.04	0.04	0.00	0.04	0.05	0.02	0.02	0.04	0.04	0.02
R5	2	0.05	0.05	0.05	0.08	0.00	0.08	0.03	0.03	0.05	0.05	0.03
R6	3	0.04	0.04	0.04	0.05	0.04	0.00	0.02	0.02	0.04	0.04	0.02
R7	1	0.11	0.11	0.11	0.16	0.11	0.16	0.00	0.05	0.11	0.05	0.05
R8	1	0.11	0.11	0.11	0.16	0.11	0.16	0.05	0.00	0.11	0.11	0.05
R9	2	0.05	0.05	0.05	0.08	0.05	0.08	0.03	0.03	0.00	0.05	0.03
R10	2	0.05	0.05	0.05	0.08	0.05	0.08	0.05	0.03	0.05	0.00	0.03
R11	1	0.11	0.11	0.11	0.16	0.11	0.16	0.05	0.05	0.11	0.11	0.00

 Table 7. Total relation matrix.

		R1	R2	R3	R4	R5	R6	R 7	R 8	R9	R10	R11
		2	2	2	3	2	3	1	1	2	2	1
R1	2	0.06	0.11	0.11	0.16	0.11	0.16	0.06	0.05	0.11	0.10	0.05
R2	2	0.11	0.06	0.11	0.16	0.11	0.16	0.06	0.05	0.11	0.10	0.05
R3	2	0.11	0.11	0.06	0.16	0.11	0.16	0.06	0.05	0.11	0.10	0.05
R4	3	0.07	0.07	0.07	0.06	0.07	0.11	0.04	0.04	0.07	0.07	0.04
R5	2	0.11	0.11	0.11	0.16	0.06	0.16	0.06	0.05	0.11	0.10	0.05
R6	3	0.07	0.07	0.07	0.11	0.07	0.06	0.04	0.04	0.07	0.07	0.04
R7	1	0.21	0.21	0.21	0.31	0.21	0.31	0.06	0.10	0.21	0.15	0.10
R8	1	0.21	0.21	0.21	0.32	0.21	0.32	0.11	0.06	0.21	0.21	0.11
R9	2	0.11	0.11	0.11	0.16	0.11	0.16	0.06	0.05	0.06	0.10	0.05
R10	2	0.11	0.11	0.11	0.17	0.11	0.17	0.08	0.06	0.11	0.06	0.06
R11	1	0.21	0.21	0.21	0.32	0.21	0.32	0.11	0.11	0.21	0.21	0.06

Table 8 is obtained by using step 11 of Algorithm 1. The values of D+M and D-M were used to plot the scatter diagram in Figure 10, which gives a pictorial view of the relationship between the various research sub-domains (R1 to R11) on ITS in Africa.

Table 8.	Total	relation	matrix	analysis.

	D	Μ	$\mathbf{D} + \mathbf{M}$	D-M
R1	1.35	1.06	2.41	0.29
R2	1.36	1.06	2.43	0.31
R3	1.36	1.06	2.43	0.30
R4	2.07	0.69	2.77	1.39
R5	1.36	1.06	2.42	0.30
R6	2.07	0.69	2.76	1.38
R7	0.71	2.06	2.78	-1.35
R8	0.66	2.17	2.82	-1.52
R9	1.36	1.06	2.42	0.30
R10	1.27	1.14	2.41	0.14
R11	0.66	2.17	2.83	-1.52

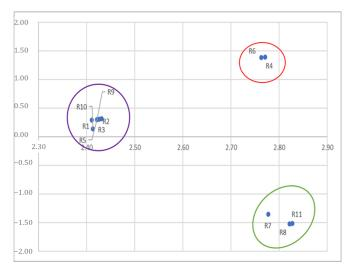


Figure 10. DEMATEL scatterplot of African ITS research landscape.

Similar steps were repeated for ITS research in Asia and Europe to obtain their corresponding DEMATEL plots. For brevity, only that of Asia (Figure 11) is shown, as Asia—like Africa—also has a number of developing countries.

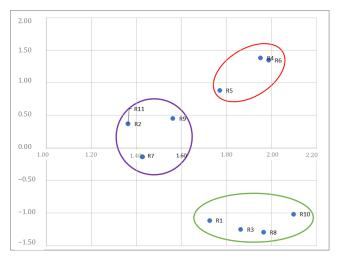


Figure 11. DEMATEL scatterplot of Asian ITS research landscape

6. Discussions, Inequalities and Research Gaps

Three distinct clusters can be seen in Figure 10. R4 (surveys) and R6 (Role of ICT and Smart Phones) were the most prominent research sub-domain; this was expected as similar results were obtained from the pair-wise matrix and the simple bar chart shown in Figures 4–6. Conversely, R7 (Supply Chain/Logistics), R8 (Ride Hailing and Smart Mobility) and R11 (UAVs and Security) in cluster 2 are the "recessive" sub-domains and could be described as potential research gaps, having received the least attention from researchers. The third cluster is somewhat peculiar—though close to the x-axis, it is still within the positive quadrant (positive x and y axes). This implies some degree of research attention, but significantly less than R4 and R6. R10 (Energy) is the lowest sub-domain on the quadrant—since it is not as niche or obscure as those in cluster 2, it might be an excellent choice for emerging researchers in African ITS to focus on.

When compared to Asian ITS, Figure 11 also shows three clusters. In the top-most cluster, Surveys (R4) and "Role of ICT and Smart Phones" (R6) also dominate, but with the inclusion of the "Big Data, ML Analytics and Cloud" research domain (R5). This is possibly a direct impact of rapid technological advancement in the direction of cloud, machine learning and big data analytics in Asia. Similar to Africa, research on Ride Sharing (R8) is also not very prevalent in Asia. However, in contrast to Africa, Asia has less research on Planning and infrastructural development (R3) and Energy (R10). These are valid as, for instance, most African countries have many projects stuck in the planning, proposal or policy-making phases, rather than in actual development. Moreover, in recent years, Asian countries, such as China and Japan, have witnessed a tremendous increase in the adoption of electric vehicles. Therefore, issues relating to fossil fuel and the reduction of CO2 emissions are not as prevalent as they are in Africa.

Focusing on the African continent alone and using Table A1 (in Appendix A) as a guide, notable research gaps can be easily identified. Prominent among these is the predominance of research on road networks, with little emphasis on other channels of transportation. Despite the numerous rivers and water bodies within and around Africa, little or no significant effort has been made to improve waterways as a transportation channel. Using Lagos, Nigeria and Johannesburg, South Africa, with frequent vehicular gridlocks as case studies, a valid justification can be made for the numerous works on traffic congestion management. However, there exist only few research works on traffic demand estimation and pattern monitoring. By analysing the transportation demand patterns and passenger variation, adequate plans can be put in place for effective infrastructural development. Moreover, despite the high level of vehicular thefts and vandalism in these cities, it comes as a surprise that research work on security is quite limited.

Smart phones are becoming increasingly popular and have been considered by researchers as cost-effective data collectors. Despite this fact, only very limited numbers of research works on the application of smart phones as ride sharing or pooling tools exist. Ride sharing, which is a seemingly obvious solution to managing traffic congestion, is also another interesting research area that has yet to be fully explored in the context of ITS in Africa. Finally, though the majority of sub-Saharan African countries enjoy significant sunshine, there are limited research works on the application of solar-powered road-side lamps, traffic control lights and recharge stations for electric vehicles.

7. Requirements for ITS in Africa

7.1. Challenges in African Transportation

Thus far, we have discussed ITS in Africa from the perspective of published authors. However, in this section, we briefly highlight the challenges of deploying ITS in Africa.

 Economic and Political Challenges: Political disputes and civil unrest coupled with outdated and/or poorly implemented policies on transportation infrastructure are major challenges to ITS in Africa. In the African Development Bank Transport Forum's report, it was noted that, among others issues, economic challenges translate to poor funding for road maintenance, while over-dependence on road transportation coupled with an increasing number of road users accelerates the wear and tear of roads. Aside from these, the unchecked population growth and corresponding increase in the number of private vehicles plying public roads is another challenge.

- **Culture:** Beyond economics, a certain cultural ethos in Africa also negatively impacts transportation. For instance, in Nigeria and many west African countries, cars are seen as symbols of social status. As such, an individual is considered "successful" if they own a car (or cars). This belief system fuels the desire to purchase more vehicles, thus increasing the number of road users and further exacerbating the challenges of road congestion.
- Vehicle Types: Abuhamoud et al. [75] performed a historic survey of the developmental phases of transportation across African countries and also discussed the most prominent means of transportation in these countries. The work showed that, aside from trekking, motorcycles and bicycles were the prominent types of vehicles. This is not unrelated to the level of poverty and low purchasing power of citizenry. Numerous statistics also show that most of the vehicles plying African roads have previously been used in the Western world. These vehicles are then brought into African cities and remain in service for between 25 and 40 years.
- **Ignored Alternatives:** In most African countries, the road network is the most utilised means of transportation. As discussed in the previous section, despite the numerous rivers and other bodies of water running through the continent, water transportation is still largely ignored. Furthermore, rail transport, which is arguably one of earlier means of transportation in Africa, is also grossly under-utilised. Though rail tracks exist in many African cities, they are either old and dilapidated or ill-maintained and decommissioned. These are potential alternatives to the poorly maintained and over congested roads.

7.2. Viable Solutions

- Ride Sharing and Car Pooling: Many African countries are communal with a high level of social cooperation. Meals and houses are often shared among family members. This communal life style makes Africa ideal for ride sharing. Currently, across Africa, popular ride hailing services include Uber and Bolt (pan Africa), In-driver (in South Africa), Ousta, Careem and TaxiDiali (in North Africa) and Allo Taxi (in Central Africa). These services are often beyond the financial reach of the average citizens; hence, alternatives such as buses, three-wheeled Tuk-Tuks (motorised Rickshaws) and motorcycles are popular across African cities. Though ride sharing/pooling is being practiced in Africa, it is mostly informal and between friends or neighbours traveling towards the same destination. However, in recent years, with the proliferation of relatively cheap Android devices, formal car-pooling solutions such as Jumpin Rides in South Africa and Jekalo in Nigeria are beginning to emerge.
- **Train and Railways:** Railways are one of the earliest transportation media in Africa. With nearly 70,000 km of rail tracks across the continent and the capacity to transport large numbers of people and goods simultaneously, trains should be a very popular choice of transportation in Africa; however, this is not the case.

Though train services are popular in countries such as South Africa (with the continent's largest train network, at about 23,000 km) and Egypt (5500 km), as shown in Figure 12, their utilisation pales in comparison to transportation by roads. In Nigeria, for instance, despite having nearly 4000 km of railways, trains are grossly underutilised.

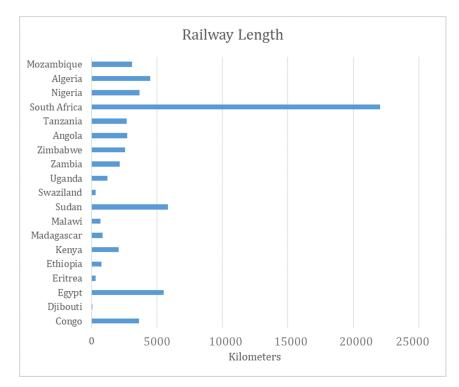


Figure 12. African railway length [76].

Train networks are well established in Europe, with an average passenger count of about 640 billion passengers annually [76]. This is in sharp contrast to Africa's 22 billion, despite the fact that Africa has a larger population. Luckily, African governments have begun to realize this, and efforts are being put in place to improve railway transportation in Africa. Some of these projects include the African Union's AUR, an organisation set up to interconnect railway lines across Africa. Similarly, a partnership between the African Union Development Agency and New Partnership for Africa's Development (AUDA-NEPAD) is in place for the development of an integrated high-speed rail network, which is projected to interconnect landlocked countries, connect African regions and establish a Trans-Africa beltway by 2033. At a local level, there a number of metro-lines under construction in various countries. For instance, in Algeria, the Annaba, Mostaganem and Setif Tramways are under construction. Egypt has a number of Cairo metro lines being worked on, while in Tunisia, the Tunis Réseau Ferroviaire Rapide is being constructed. In Nigeria, the Lagos Rail Mass Transit, Abuja Light Rail and the Lagos-Kano railway are at different stages of construction. This is also the case with the Gautrain Expansion and Blue Downs Commuter services in South Africa [77,78].

Water transportation: There are over 100 rivers and 7 lakes in Africa, and they can
provide unique opportunities for water transportation across the continent. Though a
number of water-based transportation methods are in operation, such as passenger
and cargo freighting being operated across Lakes Malawi and Victoria in SouthEastern Africa, the Nile river in Egypt, Rivers Niger and Benue (Nigeria) and River
Congo (DR Congo), African water transportation is still in its infancy. Rather than
over-relying on road transportation, Africa can replicate some of the solutions that
have been successfully implemented in European cities, such as Venice in Italy. In [79],
the authors discussed a number of potential intra-continental water transportation
channels, including a White Nile River–Lake Victoria channel, which would link
Northern and Southern Africa; the Lake Tanzania–Congo River channel and the Zambezi River–Lake Malawi channel. Beyond these, cities such as Bukavu (DR Congo),
Lagos and Port Harcourt (Nigeria) could benefit from water-based taxi/ferry services
similar to those in Venice, Italy. Though these are potential solutions, the actualisa-

tion of these channels would require, among other things, major engineering works to dredge and interconnect these water bodies as well as cordial relationships and political agreements between the respective countries through which the channels would traverse.

• **5G and Data Ferrying Drones:** Drone technology has emerged from a niche area, previously reserved for the American army, into a commodity technology used worldwide to provide different services in different environments. It has been reported that drones have been used in Rwanda and Malawi to support the transportation of HIV blood samples from isolated areas to laboratories in cities and towns. While still in the research phase, studies published in [80,81] have revealed that drones can be used to extend 5G support to rural and isolated areas where there are no incentives for telecommunication providers to deploy a 5G infrastructure. Furthermore, models of data ferrying have also been proposed in [82]. These models can be used in conjunction with IoT systems [83] to efficiently deploy drones for different purposes in the African context.

8. Proposed ITS Architecture for Africa

Having surveyed the state of ITS in Africa and also discussed the African requirements, in this section, we propose a high-level conceptual integrated ITS architecture for Africa. The architecture integrates the various transportation media identified in the previous sections. It is built upon four primary building blocks: connected/"online" transport media (trains, ferries and buses), a drone network, a hybrid cloud–fog control system and the "connected" commuters. These are as depicted in Figure 13, which shows our proposed layered architecture for the integrated African ITS, with the layers described as follows:

- **Commuters:** These are passengers who utilize the ITS. Passengers are able to plan their trips beforehand and select the transport medium that best suits their journey. Using their smart mobile phones or computers, tickets can be purchased online and seats booked. This booking system is provided by the cloud-based Passenger and Ticketing Management System (PTS).
- **Passenger Information Displays (PID):** These simply display information about the arrivals and departures of transport media, as well as relevant travel schedule information. The PID could be screens mounted around the stations and connected to the fog node or could be accessed through the commuters' smart devices.
- **Transport Media:** These include railways (trains), waterways (ferries and boats) and road (cars, buses etc.). Each of these have a station/terminus where commuters embark and/or disembark.
- Location Sensors: GPS devices that monitor the locations of transport media in realtime.
- Edge Devices: These are installed at each station and actively monitor the ingress and egress of transport media. By communicating with the GPS sensors on each vehicle, the edge device can calculate the estimated arrival time, update travel schedules on the PID, send details to the fog nodes for local processing (or the cloud for advanced processing and storage) and onward dissemination to the commuters' smart devices.
- **Drones:** These serve three roles: (i) as communication base stations, augmenting the traditional wireless cellular network towers, especially in remote locations (outside main cities); (ii) as surveillance systems in cases of accidents, faults or breakdowns, to locate the broken down trains/ferries/buses in remote location; and (iii) data ferries from sites of breakdowns to processing or control centres.
- **Fog Nodes:** These are small and distributed clouds located close to the end user. Their proximity reduces transmission latency, thus making them well suited for local and near real-time processing. They are responsible for updating the PID as well as on-site ticketing.
- Cloud-based Passenger and Ticketing Management System: A cloud-based solution that incorporates the following:

- 1. Passenger ticket-issuing and managing commuter tickets and bookings;
- 2. Schedule management, which provides information about travel schedules for the various transport media. Real-time information is received from the edge devices at each station or the fog nodes;
- 3. Route planning—i.e., helping commuters plan their journeys by selecting the best combination of transportation media to travel from a source to destination.

With the proposed ITS architecture, an integrated system that encompasses multiple means of transportation can be achieved for the African continent.

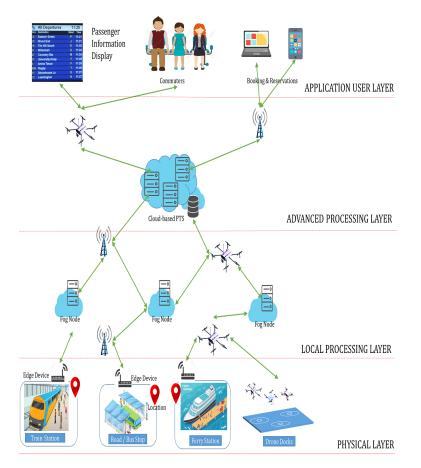


Figure 13. Layered architecture for an integrated ITS.

9. Conclusions

The African Intelligent Transportation Systems (ITS), despite being in their infancy, have been growing in the past few years. The proliferation of cheap Android-based smart phones has also helped to improve the situation with the advent of popular vehicle-asa-service solutions such as Uber and Bolt. Despite the relative growth, there is still a significant gap between ITS in Africa and the developed world.

In this work, a systematic review of research works on ITS in Africa was conducted using publications from three major repositories (IEEE Xplore, Elsevier ScienceDirect and Springer Link). Eleven research domains were identified, spread across 53 publications. The distribution of articles across these domains was presented, and it was discovered that most publications were survey papers on ITS opportunities and challenges, with only a handful focusing on electric vehicles and ride sharing.

A hybrid multi-criteria analysis model, which combined Analytical Hierarchical Process with Decision Making Trial and Evaluation, was used to analyse the African ITS research landscape. The outputs of the systematic review were fed as input to the hybrid model. The final output was a pictorial illustration of the research landscape, showing gaps for potential future research works. Furthermore, inequalities in ITS across African countries and other continents were also revealed. Following this, Africa's peculiarity and ITS options for the continent were discussed. Finally, a high-level conceptual architecture for an integrated transport system for Africa, which encompasses road, water and railways, was proposed.

This work has identified a number of research gaps, any of which could be considered for future works. Furthermore, the roles of technologies of the fourth industrial revolution, including the Internet of Things, big data analytics and fog/cloud computing in African ITS could also be considered as potential future work.

Author Contributions: Conceptualisation, O.O.A. and A.B.B.; methodology, O.O.A.; validation, A.B.B. and I.A.O.-A.; formal analysis, I.A.O.-A.; investigation, O.O.A.; resources, H.C.M.; data curation, H.C.M.; writing—original draft preparation, O.O.A.; writing—review and editing, A.B.B. and I.A.O.-A.; visualisation, H.C.M. All authors have read and agreed to the published version of the manuscript.

Funding: This research received no external funding.

Institutional Review Board Statement: Not applicable.

Informed Consent Statement: Not applicable.

Conflicts of Interest: The authors declare no conflict of interest.

Appendix A

Ref.	Country	Focus	Sub-Focus	Tool	Algorithm/Platform	Medium
[37]	Algeria	Infrastructure	Vehicle-Sensor- Networks	IoT and WSN	VANET	Road
[17]	Cameroon	Traffic control	Surveillance	Software simulations	Genetic Algorithm	Road
[31]	DRC	Traffic control	Congestion avoidance	Radar systems	Waterways	
[42]	Egypt	IoT in ITS	IoV opportunities and challenges	Review/Survey		
[41]	Ethiopia	ITS development	ITS opportunities and challenges	Review/Survey		Road
[22]	Ghana	Mobility	School buses	Review/Survey		Road
[23]	Ghana	ITS development	ITS opportunities and challenges	Review/Survey		Road, Rail
[39]	Kenya	Infrastructure	Data collection	Smart Phones		Road
[46]	Kenya	Vehicle speed	Vehicle-2-Driver	Smart Phones	KNN, TTS	Road
[51]	Kenya	Vehicle insurance	Insurance	Smart Phones		Road
[60]	Morocco	Road accidents	V2x Accident Prevention	IoT and WSN		Road
[18]	Nigeria	Traffic control	Traffic lights	LED and Halogen Lamps	Road	
[4]	Nigeria	Traffic control	Traffic lights (TL)	Software simulations	Round-Robin	Road
[28]	Nigeria	Energy	Carbon emission	Software	LEAP	Road
[24]	Nigeria/South Africa	Logistics	Indoor carts	Multi-sensors		Warehouses
[45]	Nigeria/South Africa	Traffic routing	Improving VANET	Software simulations	CSO + VANET, GA	Road
[32]	Senegal	ITS development	ITS and Economics	Review/Survey		
[40]	Senegal	ICT in ITS		Review/Survey		
[53]	Senegal	Infrastructure	Data collection	Smart Phones		Road
[57]	Senegal	Mobility	Traffic Management	Smart Phones	Public Buses	Road
[16]	South Africa	Traffic control	Traffic lights	Review/Survey		Road

 Table A1. Cross-cutting connections in published articles on ITS in Africa.

Ref.	Country	Focus	Sub-Focus	Tool	Algorithm/Platform	Medium
[30]	South Africa	Traffic control	EV Preemption	Software simulations	Queuing Theory	Road
[33]	South Africa	Energy	Fuel consumption	Software simulations	Regression analysis	Road
[34]	South Africa	Energy	Fuel consumption	Software simulations	Empirical models	Road
[36]	South Africa	Energy	Fuel consumption	Software simulations	Empirical models	Road
[35]	South Africa	Fuel	Speed control	Software simulations	Maths models	Road
[19]	South Africa	Infrastructure	Autonomous vehicles	Review/Survey		Road
[44]	South Africa	Security	Vehicle tracking	Cameras, Software	iFogSim	Road
[47]	South Africa	Vehicle speed	Vehicle-2-Driver	Multi-sensors	Audio alerts	Road
[67]	South Africa	Data muling	Vehicle as a data ferry	Raspberry Pi + ZigBee/WiFi		Road
[48]	South Africa	ITS development	ITS opportunities and challenges	Review/Survey		Road
[49]	South Africa/ Botswana	ICT in ITS		Review/Survey		Road
[50]	South Africa	IoT in ITS	IoV protocols	Software simulations	OMNET++	Road
[52]	South Africa	Traffic control	TL preemption	Smart Phones		Road
[54]	South Africa	ITS development	Fleet Management	IoT and WSN		Road
[55]	South Africa/Zambia	Logistics	Food preservation	RFID	Regression Analysis	Road
[56]	South Africa	Mobility	Ride sharing	Smart Phones	Uber	Road
[62]	South Africa	Energy	EV penetration	Review/Survey		Road
[27]	South Africa	Road accidents	Driving behaviours	Accelerometer		Road
[58]	South Africa	Road accidents	Cost implication	Software simulations	Bayesian network	Road
[59]	South Africa	Road accidents	V2V, V2I Accident prevention	IoT and WSN		Road
[64]	South Africa	ITS development	IoV opportunities and challenges	Software simulations	VANET	Road
[29]	South Africa	Drones	Path planning	Multi-sensors		Aerial
[65]	South Africa	Traffic control	Improving VANET	Software simulations	VANET, DBSMA	Road
[66]	South Africa	Security	LPR	Raspberry Pi, Cameras	OpenALPR	Road
[26]	South Africa/Zimbabwe	Road accidents	Robot first aid: opportunities and Challenges	Review/Survey		Road
[25]	Tunisia	Mobility	Ride sharing	Review/Survey		Road
[43]	Zimbabwe	ITS development	Fleet Management	Software simulations	Krejcie and Morgan formula	Road
[20]	Africa	ITS development	ITS opportunities and challenges	Review/Survey		
[63]	Africa	Energy	Carbon emission	Review/Survey		Road
[61]	Africa	Road accidents	Drowsiness detection	Software simulations	GAN, CNN	Road

Table A1. Cont.

References

- Wang, W.; Krishnan, R.; Diehl, A. Advances and Challenges in Intelligent Transportation: The Evolution of ICT to Address Transport Challenges in Developing Countries. Transport and ICT Connections, 2015, 26, World Bank. Available online: worldbank.org/en/topic/transport/.../connections-note-26 (accessed on 1 December 2020).
- 2. Singh, B.; Gupta, A. Recent Trends in Intelligent Transportation Systems: A Review. J. Transp. Lit. 2014, 9, 30–34. [CrossRef]
- 3. Wahab, N.; Seow, T.; Radzuan, I.; Mohamed, S. A Systematic Literature Review on The Dimensions of Smart Cities. *IOP Conf. Ser. Earth Environ. Sci.* 2020, 498, 012087. [CrossRef]
- Ajayi, O.; Bagula, A.; Isafiade, O.; Noutouglo, A. Effective Management of Delays at Road Intersections Using Smart Traffic Light System. In Proceedings of the Intlernational Conference on e-Infrastructure and e-Services for Developing Countries, Porto-Novo, Benin, 3–4 December 2019; Springer: Cham, Switzerland, 2019; pp. 84–103.
- Bagula, A.; Castelli, L.; Zennaro, M. On the design of smart parking networks in the smart cities: An optimal sensor placement model. Sensors 2015, 15, 15443–15467. [CrossRef]
- 6. Wirasinghe, S.C.; Kattan, L.; Rahman, M.M.; Hubbell, J.; Thilakaratne, R.; Anowar, S. Bus rapid transit—A review. *Int. J. Urban Sci.* 2013, *17*, 1–31. [CrossRef]
- 7. Adeniran, A. Idea of Smart Development in the Fourth Industrial Revolution Emphasis on Smart Road. SF J. Telecommun. 2017, 1, 1–6.

- Cledou, G.; Estevez, E.; Barbosa, L. A taxonomy for planning and designing smart mobility services. *Gov. Inf. Q.* 2018, 35, 61–76. [CrossRef]
- 9. Behruz, H.; Chavoshy, A.P.; Mozaffari, G. Challenges of implementation of intelligent transportation systems in developing countries: Case study–Tehran. *WIT Trans. Ecol. Environ.* **2013**, *179*, 977–987.
- Ameen, H.A.; Zaidan, B.B.; Zaidan, A.A.; Saon, S.; Nor, D.M.; Malik, R.Q.; Kareem, Z.H.; Garfan, S.; Zaidan, R.A.; Mohammed, A. A Deep Review and Analysis of Data Exchange in Vehicle-to-Vehicle Communications Systems: Coherent Taxonomy, Challenges, Motivations, Recommendations, Substantial Analysis and Future Directions. *IEEE Access* 2019, 7, 158349–158378. [CrossRef]
- 11. Tan, S.; Taeihagh, A. Smart city governance in developing countries: A systematic literature review. *Sustainability* **2020**, *12*, 899. [CrossRef]
- 12. Winkowska, J.; Szpilko, D.; Pejić, S. Smart city concept in the light of the literature review. *Eng. Manag. Prod. Serv.* **2019**, *11*, 70–86. [CrossRef]
- 13. Adeniran, A. Impacts of the Fourth Industrial Revolution on Transportation in the Developing Nations. IESRJ 2016, 2, 56-60.
- 14. Cisse, Y.; Pambuka, N. Adapting First World Systems to Improve African Mobility. Intelligent Transport. 2020. Available online: https://www.intelligenttransport.com/transport-articles/95942/adapting-first-world-systems-to-improve-african-mobility/ (accessed on 1 December 2020).
- 15. Middleton, L. Freedom to Move: Transportation in African Cities. AURI Policy Brief 6, 2018; p. 13. Available online: https://www.urbanafrica.net/wp-content/uploads.../Mobility_ENG.pdf (accessed on 5 December 2020).
- Olayode, I.; Tartibu, L.; Okwu, M.; Uchechi, U. Intelligent transportation systems, un-signalized road intersections and traffic congestion in Johannesburg: A systematic review. *Procedia CIRP* 2020, *91*, 844–850. [CrossRef]
- 17. Mfenjou, M.; Ari, A.; Njoya, A.N.; Mbogne, D.; Abdou, W.; Spies, F. *Control Points Deployment in an Intelligent Transportation System for MONITORING Inter-Urban Network Roadway*; J. King Saud University-Computer and Information Sciences; Elsevier: Amsterdam, The Netherlands, 2019.
- 18. Osigbemeh, M.; Onuu, M.; Asaolu, O. Design and development of an improved traffic light control system using hybrid lighting system. J. Traffic Transp. Eng. Engl. Ed. 2017, 4, 88–95. [CrossRef]
- 19. Wyn, J.; Maina, J.W. Guidelines for the use of accelerated pavement testing data in autonomous vehicle infrastructure research. J. *Traffic Transp. Eng. Engl. Ed.* **2019**, *6*, 273–281.
- 20. Mfenjou, M.L.; Ari, A.A.; Abdou, W.; Spies, F. Methodology and trends for an intelligent transport system in developing countries. *Sustain. Comput. Informatics Syst.* 2018, 19, 96–111. [CrossRef]
- Saidi, S.; Mani, V.; Mefteh, H.; Shahbaz, M.; Akhtar, P. Dynamic linkages between transport, logistics, foreign direct Investment, and economic growth: Empirical evidence from developing countries. *Transp. Res. Part A Policy Pract.* 2020, 141, 277–293. [CrossRef]
- 22. Agyeman, S.; Cheng, L. Analysis of barriers to perceived service quality in Ghana: Students' perspectives on bus mobility attributes. *Transp. Policy* 2020, *99*, 63–85. [CrossRef]
- 23. Okyere, D.K.; Poku-Boansi, M.; Adarkwa, K.K. Connecting the dots: The nexus between transport and telecommunication in Ghana. *Telecommun. Policy* **2018**, *42*, 836–844. [CrossRef]
- 24. Oyejide, O.J.; Okwu, M.O.; Tartibu, L.K.; Olayode, O.I. Development of Sensor Controlled Convertible Cart-Trolley. *Procedia CIRP* 2020, *91*, 71–79. [CrossRef]
- 25. Kilian-Yasin, K.; Wöhr, M.; Tangour, C.; Fournier, G. Social acceptance of alternative mobility systems in Tunis. *Transp. Res. Procedia* **2016**, *19*, 135–146. [CrossRef]
- 26. Kurebwa, J.G.; Mushiri, T. Passenger car safety and emergency healthcare: A literature review. *Procedia Manuf.* **2019**, *35*, 35–49. [CrossRef]
- 27. Joubert, J.W.; De Beer, D.; De Koker, N. Combining accelerometer data and contextual variables to evaluate the risk of driver behaviour. *Transp. Res. Part F: Traffic Psychol. Behav.* 2016, 41, 80–96. [CrossRef]
- 28. Maduekwe, M.; Akpan, U.; Isihak, S. Road transport energy consumption and vehicular emissions in Lagos, Nigeria: An application of the LEAP model. *Transp. Res. Interdiscip. Perspect.* **2020**, *6*, 100172. [CrossRef]
- 29. Fouche, G.J.; Malekian, R. Drone as an autonomous aerial sensor system for motion planning. *Measurement* **2018**, *119*, 142–155. [CrossRef]
- Ajayi, O.; Bagula, A.; Chukwubueze, I.; Maluleke, H. Priority Based Traffic Pre-emption System for Medical Emergency Vehicles in Smart Cities. In Proceedings of the 2020 IEEE Symposium on Computers and Communications (ISCC), Rennes, France, 7 July 2020; pp. 1–7.
- Adediji, O.A.; Alomari, M.K. Successful implementation of radar monitoring system and increased intelligence capacity on Congo River. In Proceedings of the 2018 7th International Conference on Industrial Technology and Management (ICITM), Oxford, UK, 7–9 March 2018; pp. 362–366. [CrossRef]
- Mboup, G. Creating Digital, Smart Cities for Smart Economies: From Big Cities to Digital Urban Centers. In Smart Economy in Smart Cities 2017; Springer: Singapore, 2017; pp. 931–948.
- Hoffman, A.J.; van der Westhuizen, M. Empirical model for truck route fuel economy. In Proceedings of the 2019 IEEE Intelligent Transportation Systems Conference (ITSC), Auckland, New Zealand, 27 October 2019; pp. 914–919.
- 34. Hoffman, A.J.; van der Westhuizen, M. An empirical model for the assessment of truck driver fuel economy. In Proceedings of the 2019 IEEE Intelligent Transportation Systems Conference (ITSC), Auckland, New Zealand, 27 October 2019; pp. 637–642.

- Akpa, N.E.; Booysen, M.J.; Sinclair, M. Fuel savings as an incentive for speed compliance in the informal public transport industry in South Africa. In Proceedings of the 2019 IEEE Intelligent Transportation Systems Conference (ITSC), Auckland, New Zealand, 27 October 2019; pp. 492–496.
- Hoffman, A.J. Quantifying the impact of freight transport performance on the total economic cost of cargo importers. In Proceedings of the 2019 IEEE Intelligent Transportation Systems Conference (ITSC), Auckland, New Zealand, 27 October 2019; pp. 649–654.
- 37. Bellaouar, S.; Guerroumi, M.; Derhab, A.; Moussaoui, S. Towards Heterogeneous Architectures of Hybrid Vehicular Sensor Networks for Smart Cities. In *Smart Cities 2018*; Springer: Cham, Switzerland, 2018; pp. 51–70.
- 38. Chakwizira, J. The Intersection of Spatial Fragmentation and Smart Transport Planning in Gauteng Province, South Africa: Constraints and Opportunities. In *Advances in Human Aspects of Transportation*. *AHFE 2020*. *Advances in Intelligent Systems and Computing*; Stanton, N., Ed.; Springer: Cham, Switzerland, 2020; Volume 1212. [CrossRef]
- Wamburu, J.; Kaguma, D.; Tatsubori, M.; Walcott-Bryant, A.; Bryant, R.E.; Weldemariam, K. Roaming Nairobi roads: Instrumenting roads under resource constraints. In Proceedings of the 2017 IEEE/ACM 4th International Conference on Mobile Software Engineering and Systems (MOBILESoft), Buenos Aires, Argentina, 22 May 2017; pp. 100–109.
- Mboup, G. Smart infrastructure development makes smart cities—Promoting smart transport and ICT in Dakar. In Smart Economy in Smart Cities 2017; Springer: Singapore, 2017; pp. 871–904.
- 41. Bireda, T. Intelligent Transport System in Ethiopia: Status and the Way Forward. In *International Conference on Information and Communication Technology for Development for Africa* 25 September 2017; Springer: Cham, Switzerland, 2017; pp. 34–45.
- 42. Adly, A.S. Integrating Vehicular Technologies within the IoT Environment: A Case of Egypt. In *Connected Vehicles in the Internet of Things* 2020; Springer: Cham, Switzerland, 2020; pp. 85–100.
- Muchaendepi, W.; Mbohwa, C.; Kanyepe, J. Intelligent Transport Systems and its Impact on Performance of Road Freight Transport in Zimbabwe. In Proceedings of the 2018 IEEE International Conference on Industrial Engineering and Engineering Management (IEEM), Bangkok, Thailand, 16 December 2018; pp. 80–83.
- 44. Sinqadu, M.; Shibeshi, Z.S. Performance Evaluation of a Traffic Surveillance Application Using iFogSim. In International Conference on Wireless Intelligent and Distributed Environment for Communication 6 May 2020; Springer: Cham, Switzerland, 2020; pp. 51–64.
- 45. Bello-Salau, H.; Onumanyi, A.J.; Abu-Mahfouz, A.M.; Adejo, A.O.; Mu'Azu, M.B. New discrete cuckoo search optimization algorithms for effective route discovery in IoT-based vehicular ad-hoc networks. *IEEE Access* 2020, *8*, 145469–145488. [CrossRef]
- 46. Obuhuma, J.; Okoyo, H.; Mcoyowo, S. Real-time Driver Advisory Model: Intelligent Transportation Systems. In Proceedings of the 2018 IST-Africa Week Conference (IST-Africa), Gabarone, Botswana, 9 May 2018; p. 1.
- 47. Akpa, N.E.; Booysen, M.J.; Sinclair, M. Auditory intelligent speed adaptation for long-distance informal public transport in South Africa. *IEEE Intell. Transp. Syst. Mag.* **2016**, *8*, 53–64. [CrossRef]
- Bashingi, N.; Hassan, M.M.; Masinde, M. Possible Challenges of Integrating ICTs into the Public Transportation System in the Free State Province, South Africa. In Proceedings of the International Conference on e-Infrastructure and e-Services for Developing Countries, Cotonou, Benin, 15 December 2015; Springer: Cham, Switzerland, 2015; pp. 66–69.
- Bashingi, N.; Hassan, M.M.; Das, D.K. Information Communication Technologies for Travel in Southern African Cities. In Proceedings of the International Congress and Exhibition Sustainable Civil Infrastructures, Cairo, Egypt, 10 November 2019; Springer: Cham, Switzerland, 2019; pp. 114–127.
- 50. Thakur, A.; Malekian, R. Internet of vehicles communication technologies for traffic management and road safety applications. *Wirel. Pers. Commun.* **2019**, *109*, 31–49. [CrossRef]
- 51. Walcott-Bryant, A.; Tatsubori, M.; Bryant, R.E.; Oduor, E.; Omondi, S.; Osebe, S.; Wamburu, J.; Bent, O. Harsh brakes at potholes in Nairobi: Context-based driver behavior in developing cities. In Proceedings of the 2016 IEEE 19th International Conference on Intelligent Transportation Systems (ITSC), Rio de Janeiro, Brazil, 1 November 2016; pp. 675–681.
- 52. Madisa, M.K.; Joseph, M.K. Android and Cloud Based Traffic Control System. In Proceedings of the 2018 International Conference on Advances in Big Data, Computing and Data Communication Systems (icABCD), Durban, South Africa, 6 August 2018; pp. 1–4.
- 53. Wang, Y.; Correia, G.; de Romph, E.; Santos, B.F. Road Network Design in a Developing Country Using Mobile Phone Data: An Application to Senegal. *IEEE Intell. Transport. Syst. Mag.* **2020**, *12*, 36–49. [CrossRef]
- Masinde, M.; Shoman, A.; Mostafa, M.H. Internet of Things-Based Framework for Public Transportation Fleet Management in Non-smart City. In Proceedings of the International Conference on Emerging Technologies for Developing Countries, Cotonou, Benin, 29 May 2018; Springer: Cham, Switzerland, 2018; pp. 3–17.
- Emenike, C.C.; Van Eyk, N.P.; Hoffman, A.J. Improving cold chain logistics through RFID temperature sensing and predictive modelling. In Proceedings of the 2016 IEEE 19th Intlernational Conference on Intelligent Transportation Systems (ITSC), Rio de Janeiro, Brazil, 1 November 2016; pp. 2331–2338.
- 56. Giddy, J.K. Travel Patterns of Uber Users in South Africa. In *New Directions in South African Tourism Geographies* 2020; Springer: Cham, Switzerland, 2020; pp. 113–127.
- Demissie, M.G.; Phithakkitnukoon, S.; Sukhvibul, T.; Antunes, F.; Gomes, R.; Bento, C. Inferring passenger travel demand to improve urban mobility in developing countries using cell phone data: A case study of Senegal. *IEEE Trans. Intell. Transp. Syst.* 2016, 17, 2466–2478. [CrossRef]
- Makaba, T.; Doorsamy, W.; Paul, B.S. Bayesian Network-Based Framework for Cost-Implication Assessment of Road Traffic Collisions. Int. J. Intell. Transp. Syst. Res. 2020, 14, 1–4. [CrossRef]

- Thakur, A.; Malekian, R.; Bogatinoska, D.C. Internet of things based solutions for road safety and traffic management in intelligent transportation systems. In Proceedings of the International Conference on ICT Innovations, Skopje, Macedonia, 18 September 2017; Springer: Cham, Switzerland, 2017; pp. 47–56.
- Sabir, Z.; Dafrallah, S.; Amine, A. A Novel Solution to Prevent Accidents using V2I in Moroccan Smart Cities. In Proceedings of the 2019 International Conference on Computational Intelligence and Knowledge Economy (ICCIKE), Dubai, United Arab Emirates, 11 December 2019; pp. 621–625.
- 61. Ngx, e M.; Tapamo, J.R.; Burke, M. Bias Remediation in Driver Drowsiness Detection Systems Using Generative Adversarial Networks. *IEEE Access* 2020, *8*, 55592–55601. [CrossRef]
- Pillay, N.S.; Brent, A.C.; Musango, J.K. Control Theory and System Dynamics Simulations of Electric Vehicle Market Penetration in South Africa. In Proceedings of the International Conference on Emerging Trends in Electrical, Electronic and Communications Engineering, Bagatelle, Mauritius, 28 November 2018; Springer: Cham, Switzerland, 2018; pp. 403–413.
- 63. Nalule, V.R. Transitioning to a Low Carbon Economy: Is Africa Ready to Bid Farewell to Fossil Fuels? In *The Palgrave Handbook of Managing Fossil Fuels and Energy Transitions* 2020; Palgrave Macmillan: Cham, Switzerland, 2020; pp. 261–286.
- Moloisane, N.R.; Malekian, R.; Bogatinoska, D.C. Wireless machine-to-machine communication for intelligent transportation systems: Internet of Vehicles and Vehicle to Grid. In Proceedings of the 2017 40th International Convention on Information and Communication Technology, Electronics and Microelectronics (MIPRO), Opatija, Croatia, 22 May 2017; pp. 411–415.
- Feukeu, E.A.; Ngwira, S.M. Congestion mitigation in a vehicular network using DBSMA. In Proceedings of the 2016 International Conference on Advances in Computing and Communication Engineering (ICACCE), Durban, South Africa, 28 November 2016; pp. 91–95.
- 66. Rademeyer, M.C.; Barnard, A.; Booysen, M.J. Optoelectronic and Environmental Factors Affecting the Accuracy of Crowd-Sourced Vehicle-Mounted License Plate Recognition. *IEEE Open J. Intell. Transp. Syst.* **2020**, *1*, 15–28. [CrossRef]
- 67. Ngu, K.G.; Ouahada, K.; Rimer, S. Using Mini-Bus Taxis as Data Mules. In Proceedings of the 2018 IEEE 7th International Conference on Adaptive Science & Technology (ICAST), Accra, Ghana, 22 August 2018; pp. 1–7.
- 68. Saaty, T.L. The Analytic Hierarchy Process: Planning, Priority Setting, Resource Allocation; McGrew-Hill: New York, NY, USA, 1980.
- 69. Fontela, E.; Gabus, A. The DEMATEL Observer, DEMATEL 1976 Report; Battelle Geneva Research Center: Geneva, Switzerland, 1976.
- 70. Wu, W.W.; Lee, Y.T. Developing global managers' competencies using the fuzzy DEMATEL method. *Expert Syst. Appl.* **2007**, 32, 499–507. [CrossRef]
- Aung, T.S.; Luan, S.; Xu, Q. Application of multi-criteria-decision approach for the analysis of medical waste management systems in Myanmar. J. Clean. Prod. 2019, 222, 733–745. [CrossRef]
- 72. Lin, R.J. Using fuzzy DEMATEL to evaluate the green supply chain management practices. J. Clean. Prod. 2013, 40, 32–39. [CrossRef]
- 73. Islam, M.S.; Tseng, M.L.; Karia, N. Assessment of corporate culture in sustainability performance using a hierarchical framework and interdependence relations. J. Clean. Prod. 2019, 217, 676–690. [CrossRef]
- Liu, H.C.; You, J.X.; Lu, C.; Chen, Y.Z. Evaluating health-care waste treatment technologies using a hybrid multi-criteria decision making model. *Renew. Sustain. Energy Rev.* 2015, 41, 932–942. [CrossRef]
- 75. Abuhamoud, M.A.; Rahmat, R.A.; Ismail, A. Transportation and its concerns in Africa: A review. *Soc. Sci.* 2011, *6*, 51–63. [CrossRef]
- 76. Statista. Rail Passenger Traffic in Europe from 2012 to 2019 (in Billion Passenger Kilometers). Available online: www.statista. com/statistics/1104588/rail-passenger-traffic-europe/statisticContainer (accessed on 20 February 2021).
- 77. Statista. Africa: Upcoming Urban Rail Projects. 2016. Available online: www.globalmasstransit.net (accessed on 20 February 2021).
- Yakubu, D. FG Kicks-Off Lagos-Kano Railway Project. Vanguard News Nigeria. Available online: https://www.vanguardngr. com/2020/07/fg-kicks-off-lagos-kano-railway-project/ (accessed on 20 February 2021).
- 79. Valentine, H. A Trans-Africa Inland Waterway System? The Maritime Executive. 2016. Available online: www.maritime-executive. com/editorials/a-trans-africa-inland-waterway-system (accessed on 20 February 2021).
- 80. Chiaraviglio, L.; Blefari-Melazzi, N.; Liu, W.; Gutiérrez, J.A.; Van De Beek, J.; Birke, R.; Chen, L.; Idzikowski, F.; Kilper, D.; Monti, P.; et al. Bringing 5G in Rural and Low-Income Areas: Is it Feasible? *IEEE Commun. Stand. Mag.* 2017, *1*, 50–57. [CrossRef]
- Maluleke, H.; Bagula, A.; Ajayi, O. Efficient Airborne Network Clustering for 5G Backhauling and Fronthauling. In Proceedings of the 2020 16th International Conference on Wireless and Mobile Computing, Networking and Communications (WiMob) (50308), Thessaloniki, Greece, 12–14 October, 2020; pp. 99–104.
- 82. Tuyishimire, E.; Bagula, A.; Rekhis, S.; Boudriga, N. Cooperative data muling from ground sensors to base stations using UAVs. In Proceedings of of the IEEE Symposium on Computers and Communications (ISCC), Heraklion, Greece, 3–6 July 2017; pp. 35–41.
- Miazi, M.N.S.; Erasmus, Z.; Razzaque, M.A.; Zennaro, M.; Bagula, A. Enabling the Internet of Things in developing countries: Opportunities and challenges. In Proceedings of the 5th IEEE International Conference on Informatics, Electronics and Vision (ICIEV), Dhaka, Bangladesh, 13–14 May 2016; pp. 564–569.